PLANNING APPLICATION NUMBER: P14/1655

Type of approval sought		Full Planning Permission							
Ward		Halesowen North							
Applicant		Mr L. Goodby							
Location:	21, KINITHS V	NAY, HALESOWEN, B62 9HJ							
Proposal		ON OF ANTENNA MAST AND ANTENNAS IN REAR TROSPECTIVE)							
Recommendation Summary:	APPROVE SU	JBJECT TO CONDITIONS							

SITE AND SURROUNDINGS

- 1. The application site consists of an inter-war semi-detached dwelling located within a cul-de-sac of similarly designed properties.
- 2. Behind the dwelling is a splayed garden with a maximum length of 27m. To either side of the garden are the private gardens of adjoining dwellings.
- 3. To the rear of the site is the flank wall of a bungalow which is located in Fairhaven Croft and a garage parking court which is accessed from Fairfield Drive. Beyond the garage court is a development of six bungalows.

PROPOSAL

- 4. This is a retrospective planning application for the erection of 8m high amateur radio mast and associated antennas which are attached to the top of the mast.
- 5. The mast is of a slim line lattice and is of collapsible design which means it can be laid horizontally reducing the height to around 2m when not in use. A photograph has been submitted with the application to show this.

- 6. The mast is located close to the south western boundary of the site, about 16.5m from the house and 9.5m from the end of the garden.
- 7. The mast and associated antennas are used by one of the residents of the property to facilitate their amateur radio hobby.
- 8. The applicant has submitted a 12 name petition in support of the application.

HISTORY

9. None.

PUBLIC CONSULTATION

- 10. Six letters of objection have been received, following consultation with 12 adjoining neighbours, the posting of a site notice and the publication of a notice. Main issues raised:
 - Higher than house
 - Unable to sell house
 - Visual Impact/impact to view
 - Previous mast constructed at site
 - Does not needs to be as high
 - Reference made to Planning Guidance Note 13 Radio Aerials and Satellite Antennae, which advises mast should be located closer to house, and should be positioned behind existing landscape features.
- 11. Additionally, one letter of support has been received, main issues raised:
 - There have been amendments at the site for at least 8 years
 - Does not harm view
 - Does not cause interference
 - Mast is lowered when not used

OTHER CONSULTATION

12. None

RELEVANT PLANNING POLICY

- <u>National Planning Guidance</u>
 National Planning Policy Framework (2012)
 Planning Practice Guidance (2014)
- Black Country Core Strategy (2011)
 ENV 2 Historic Character and Local Distinctiveness
- <u>Unitary Development Plan (2005) (Saved Policies)</u>
 DD1 Urban Design
 DD4 Development in Residential Areas
- <u>Supplementary Planning Guidance/Documents</u> PGN 13. Radio aerials and satellite antennae

ASSESSMENT

- 13. The main issues are:
 - Policy
 - Visual Impact and Neighbour Amenity

<u>Policy</u>

14. There are no specific policies within either the Black Country Core Strategy or the Dudley Unitary Development Plan which directly deal with amateur radio installations, however, Saved Policy DD4 – Development in Residential Areas is of relevance and requires development proposals to be in keep in with the surrounding area and not to have an adverse impact upon amenity.

- 15. Also of relevance to the application is Planning Guidance Note 13 Radio Aerials and Satellite Antennae which should be treated as material consideration.
- 16. The Note states that application will as far as possible be judged on the effect that an extended mast is likely to have on the visual amenities of neighbours in the area as it is reasonable to expect that the apparatus will be used frequently.
- 17. Appropriate choice of site is considered to be crucial. Equipment should not be obtrusive from the highway or areas of public open space and a position at the side or rear in preference to the front of the building is essential. Additionally the note a states position close to the rear elevation of the building often minimises the impact on the surroundings.
- 18. The outlook from adjoining buildings, gardens and footpaths should be safeguarded by utilising existing natural screening. Conditions for natural plant screening will be attached where this is considered to be effective.
- 19. In certain circumstances the notes implies that a condition requiring the mast to be retracted (where possible) may be appropriate.
- 20. At a national level the former Planning Policy Guidance (PPG) Note 8 on Telecommunications at Para 80 stated a particularly sympathetic attitude towards the installation of masts for amateur radio operators. However, this has not been replicated by in the National Planning Policy Framework or Planning Practice Guidance.

Visual Impact and Neighbour Amenity

21. As stated above this a retrospective planning application for the erection of an 8m high slim line metal lattice mast and associated antennas within the rear garden of 21 Kiniths Way. The mast which is set onto to concrete pad is designed to be retractable, so that it can be lower into a horizontal alignment.

- 22. In terms of views from public areas these are generally limited by the existing dwelling and other dwellings in the surrounding area. Views for example can only be glimpsed through the narrow gap to No. 21 and down the access to the garage court onto Fairfield Drive.
- 23. Therefore, public views of the mast when it is in the up position are relatively limited.
- 24. It is considered that the mast in its up position can be seen from adjoining gardens and houses as there is little or no screening available to the mast, other than existing conifers within the applicants garden, the boundary fence, the applicants garage and the adjoining bungalow which is to Fairhaven Croft. Therefore, the mast would be visually intrusive when in the up position.
- 25. In terms of physical impact the slim line lattice design means therefore would be no impact in terms of light or overbearing impact.
- 26. The applicant states that when the mast is unused and is in its horizontal alignment it is understood to be no higher than 2.5m, which is not much higher than the boundary fences and is below the height of the adjoining bungalow, the applicants garage and the garages within the court to the rear
- 27. The applicant has advised that he would be amenable to a condition requiring the mast to be kept in the retractable position when not in use.
- 28. In weighing up the planning merits of the case it is considered that there are issues regarding visual impact to neighbours, despite the relatively slim line nature of the mast. However, this is significantly reduced when the mast when us in retracted state. Therefore, as such the imposition of condition requiring the mast to kept in retracted or lowered state when not in use is considered appropriate in this case, particularly as the applicant would be willing to accept a planning condition.

CONCLUSION

29. The mast is not considered to cause any harm in terms of public views, however, there are some concerns regarding the visual amenity of adjoining neighbours. However, an appropriate condition which requires the mast to only be in the vertical state when in use would reduce the impact to an acceptable level. Consideration has been given to Policy ENV 2 Historic Character and Local Distinctiveness of the Black Country Core Strategy and saved Policies DD1 Urban Design and DD4 Development in Residential Areas of the Dudley Unitary Development Plan.

RECOMMENDATION

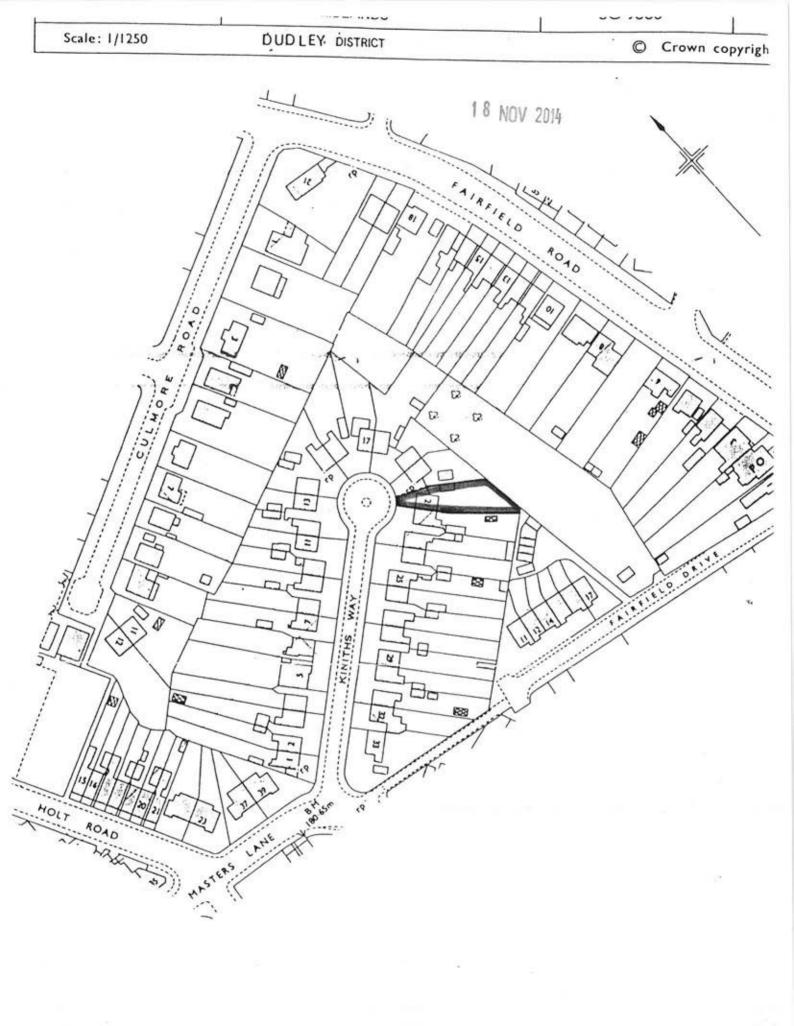
It is recommended that the application be APPROVED subject to the following conditions:

Notes to Applicant/Informative

In dealing with this application the Local Planning Authority have worked with the applicant in a positive and proactive manner, seeking solutions to problems arising in relation to dealing with the application, by seeking to help the applicant resolve technical detail issues where required and maintaining the delivery of sustainable development. The development would improve the economic, social and environmental concerns of the area and thereby being in accordance with paragraphs 186 and 187 of the National Planning Policy Framework.

Conditions and/or reasons:

- 1. The development hereby permitted shall be carried out in accordance with the following approved plans: Unreferenced plans and specification submitted with the planning application.
- 2. When the apparatus is not in use, the mast shall be maintained in its retracted, horizontal position.

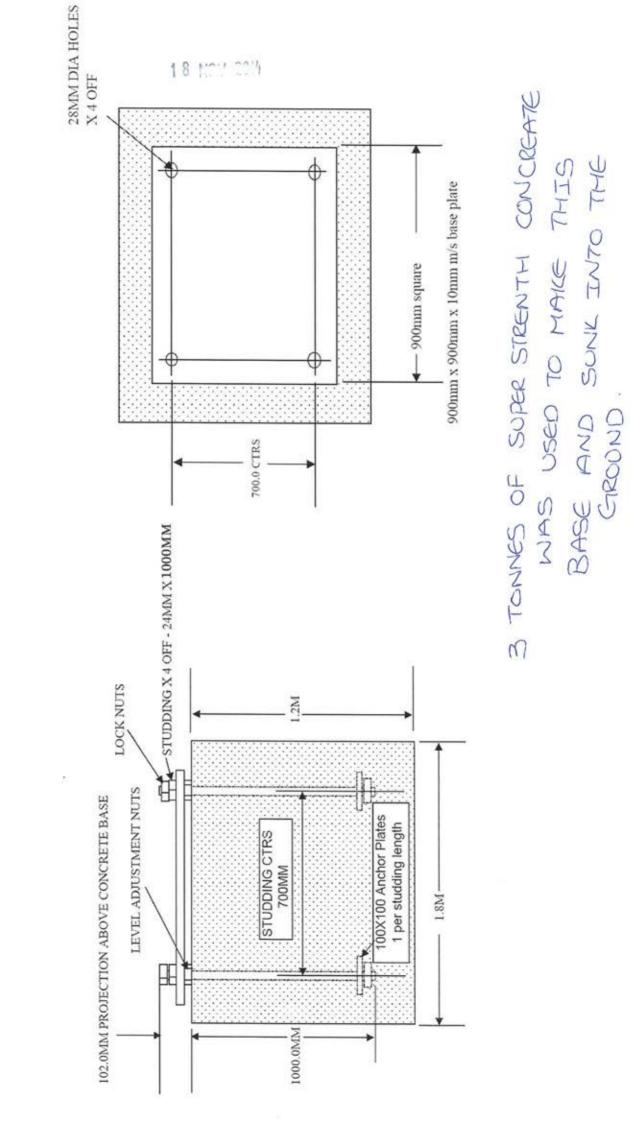


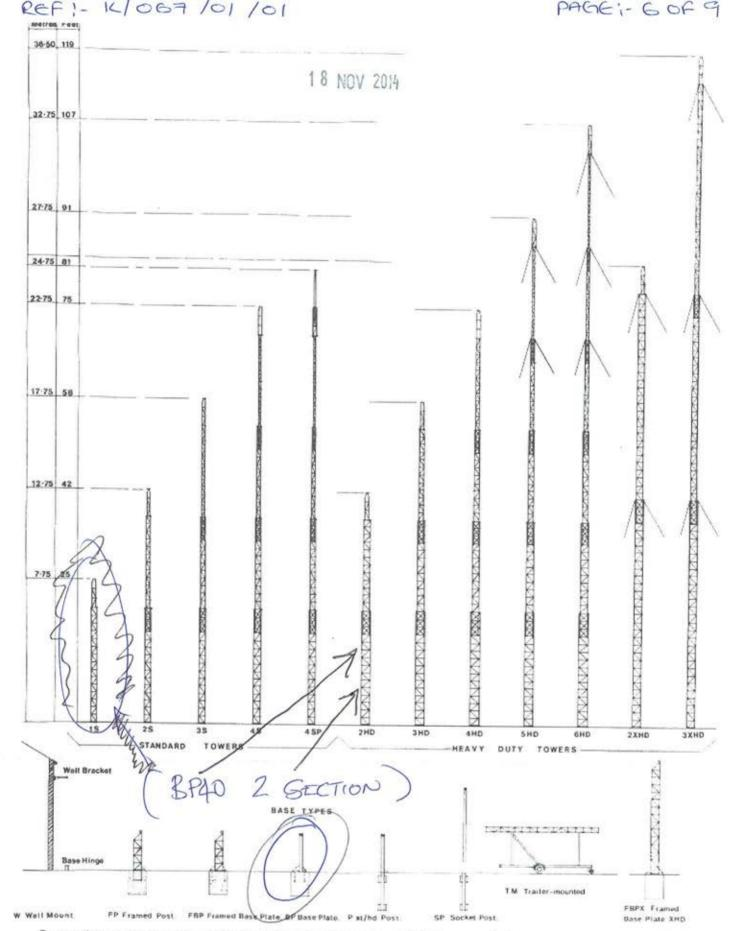
5.

1

REF :- K/067/01/01

PAGE :- 4 of 9





To specify a particular tower merely quote the tower/ base; e.g. a 35/FP is a standard 35 tower complete with FP type base.

SPECIFICATIONS

			L	3	TANDA	RD MO	DELA			1				1		HEAV	001	Y MOON	E1.8				-					
			15		28		3.5		-23		+57			2160	280		334D		480		SND		*310		ZXHD		HD .	
			M.	T1	N	FL.	M	EL	.M.	FL		21	1	M.	Et.	W.	24	м	PL	м	Pt.	M	72	м	21	M	110	
Neegte entendeu		7.75	53	12.76	42	19.25	58	22.75	75	24 25	.95		12 35	40	12.75	5.9	22.75	- 25	27,75	91	37.75	107	25.16			10		
		7,76	63	8.20	:07	3.60	05	52.0	78	11.00	98		16,20	17	3.00	25	9.03	-27.5	9,43		\$.60	22	14.40	-		110		
		Warel Speed	Kg	No.	N.G.	iliya.	Kg	ihs.	K.d	151.4	Ka	libs	Wand Speed		104	1.0	104	Ke	2118	N.C.	Ba	he	line i	Ke	-17 Iba	14.5		
Net+	Giapeci	40 mph	435	690	412	600	675	800	150	110	. 10	-64	76 mpb	400	880	430	680	875	100	275	433	203	640	+40	-	Sk.	18-	
tiean On		75.0pt	552	1010	275	600	\$75	966	150	430	80	116	100 1005	455	850	430	ARC.	275	600	215	6/13	210			16213	.ugit		
	Coguyes	dit maph	240	145	182	275	90	175	41	100	15	15	75 mph	105	150	115	360	1111	1.000	-10		240	440	400	-9060	103	- 14	
		79.0ph	80.5	015	120	265		125	16	45	6	12	100 mph	144	240	112	Lan	00 12	60	-								

ш 18 NOV 2014 HIGHTINE IN IN 18 -PAGE :- 5 OF 9 This is MY MODEC OF MAST 2 Sections Voolansess is the most of hode more AODEL W40 Ø STRUMECH VERSATOWER SYSTEM MODEL BP40 APPROVED TO \$\$5750 Part I 13M20 STANDARD SERIES 264 Nongular Section Head Unit 330 Trianguiar Section 164 Triangular Section 264 Intengular Section 10mm Brochros 26mm x 3.2mm Tube 21mm x 3.2mm luba 33mm x 3.2mm Tuble 10/12mm Brochos 10mm Brocing Smm Galv 9291 929 MODEL P60 120 × 120 × 6 RI demm Goty 04001 5.51 REF :- K/ OG7 /01/ 01 6 C C apps.telford.gov.uk.t appritetord gov.uk/plan x (1) (c) +