Proposed Dudley Archive and Local History Centre

Report to Select Committee, Regeneration, Culture and Adult Education 3rd March 2010



Corporate Property Architects

Proposed Dudley Archive and Local History Centre

- Black Country Living Museum Site
- Update of latest plans
 - Concept Designs
 - Architect's Impression
 - Schematic layouts



Corporate Property Architects










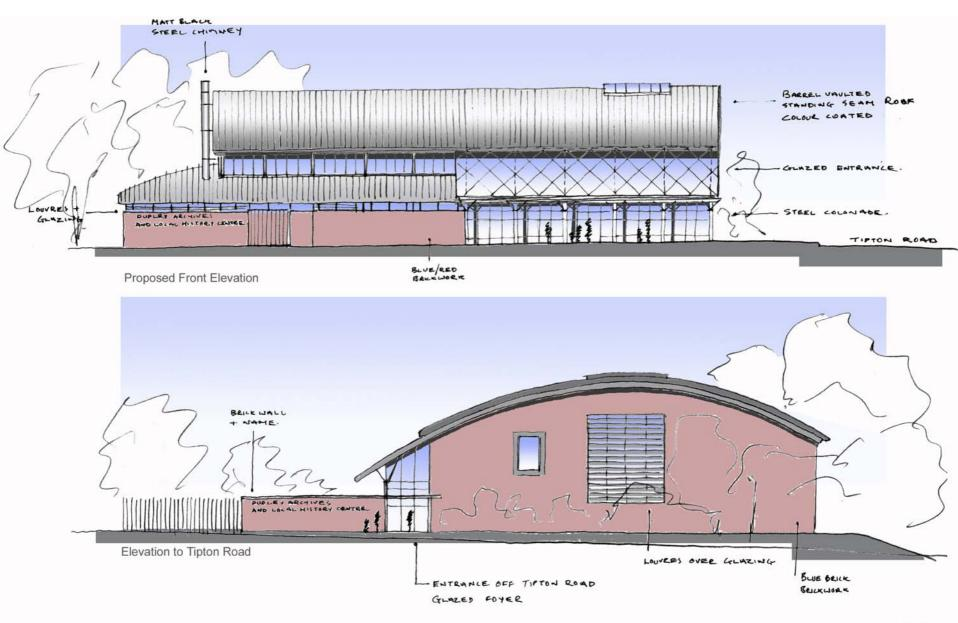
© 2010 Infoterra Ltd & Bluesky

© 2010 Tele Atlas 2°04'27.56" W elev 157 m 52°31'14.99" N

under under Bergennennen

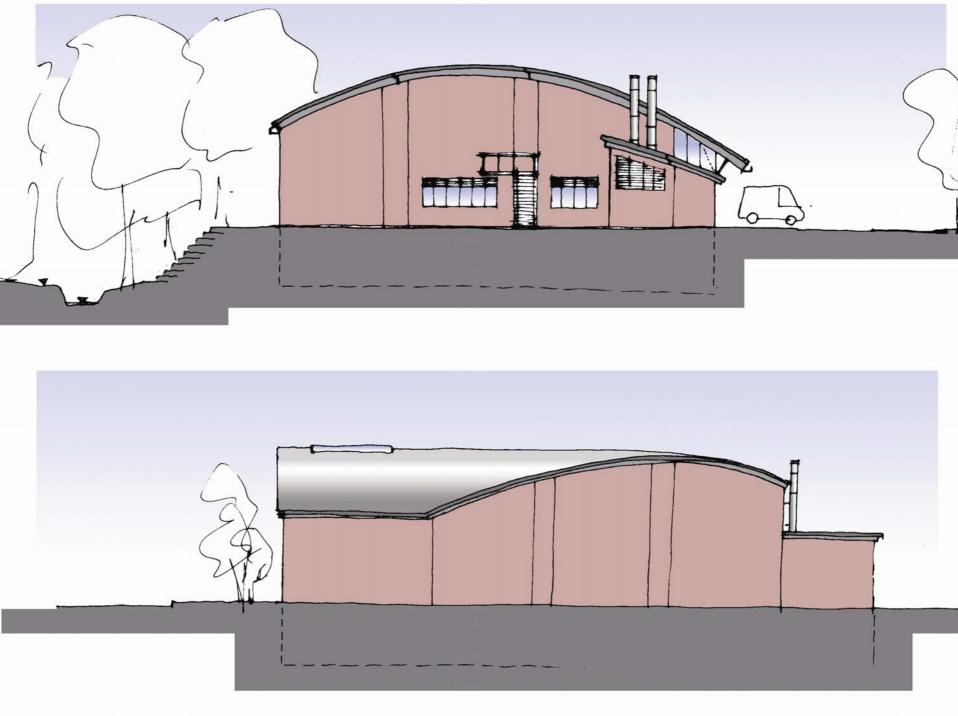
Eye alt 223 m 🔘

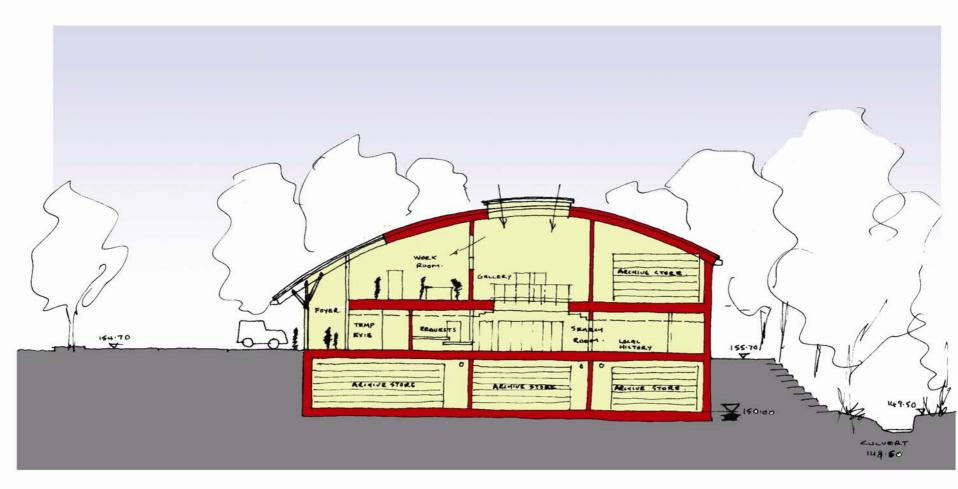




Dudley Archives and Local History Centre Sketch Elevations Scale 1:200 Corporate Property Architects

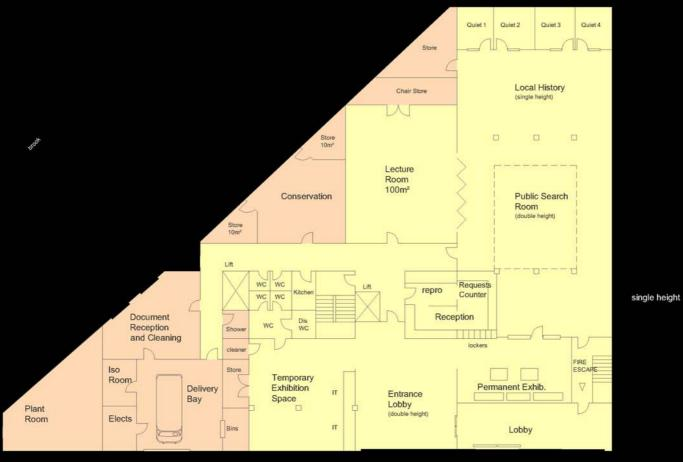






Dudley Archives and Local History Centre Sketch Section Scale 1:200 Corporate Property Architects Dudley

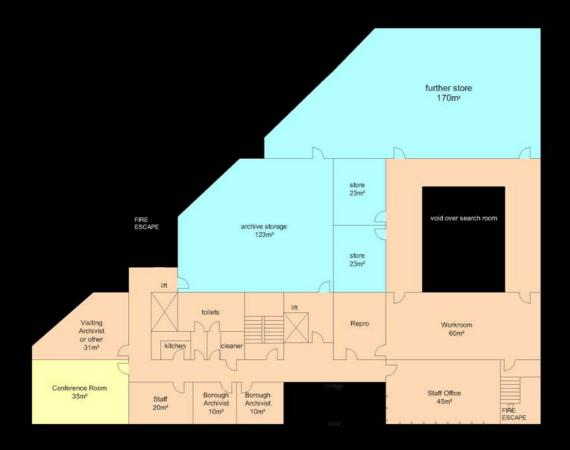




Dudley Archives and Local History sign on wall

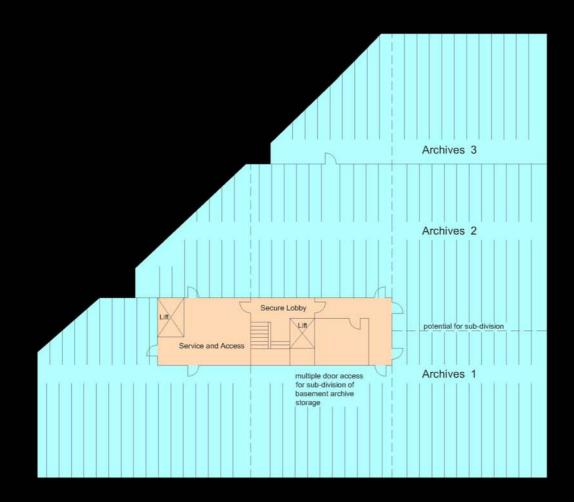


Dudley Archives Concept Scheme 2A Ground Floor Plan




Dudley Archives Concept Scheme 2A First Floor Plan

Corporate Property-Architects

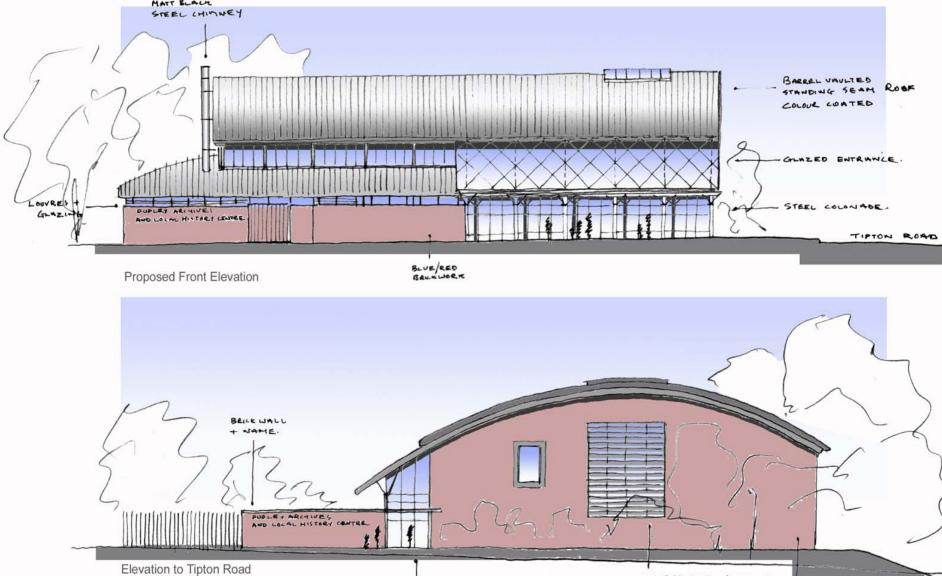


Dudley Archives Concept Scheme 2A Lower Floor Plan

Corporate Property-Architects







LOUVERS OVER GLAZING

BLUE BRICK

GLAZED FOYER

- ENTRANCE OFF TIPTON ROAD

Dudley Archives and Local History Centre Sketch Elevations Scale 1:200 Corporate Property Architects

