# PLANNING APPLICATION NUMBER:P13/0151

Type of approval sought		Listed Building Consent
Ward		Norton
Applicant		Sally Orton, Dudley Metropolitan Borough Council
Location:	MARY STEVE	NS PARK, STOURBRIDGE, WEST MIDLANDS, DY8
Proposal	LISTED BUILDING CONSENT FOR THE ALTERATIONS/AMENDMENTS TO THE EXISTING WAR MEMORIAL PLINTH AND IMPROVEMENT TO ITS SETTINGS.	
Recommendation Summary:	APPROVE SU	JBJECT TO CONDITIONS

# SITE AND SURROUNDINGS

- 1. The application site relates to Mary Stevens Park itself, which is located to the southwest of Stourbridge town centre and extends to an area of 13.65 hectares. The park lies within a predominantly residential area bound along its eastern perimeter by the Love Lane Conservation Area. The park is bound by Stanley Road to the south, Love Lane to the east, Health Lane to the north and Norton Road to the west.
- The Council offices (formerly Heath House), are situated within Mary Stevens Park to the north-western corner of the park. Parking is also located to the north-west of the park. These parking areas are accessed via the principal park entrance off Heath Lane.
- 3. To the south of the municipal offices and to the west of the main boulevard running through the park, north to south, and known as Queen's Drive, is a generally more formalised recreational park area which includes tennis and basketball courts, croquet and bowling lawns, outdoor gym, play area with paddling pool and multipurpose outdoor games space, as well as, the former mill pond of Heath Pool. This area was principally laid out during in the interwar period. To the east of Queen's Drive, which divides the park in two, is located the bandstand and public toilets with

changing rooms situated within the large open grassland setting. The wider park setting is characterised by a number of mature trees, managed flower beds and pathways. The park also incorporates features of heritage interest including two listed structures, the principal decorated ornate wrought double and single park gates with four stone piers with and lanterns (recorded on the Council's Historic Buildings Sites and Monuments Record under HBSMR 1780), and the War memorial positioned off Queen's Drive within the northern aspect of the park (recorded on the Council's Historic Buildings Sites and Monuments Record under HBSMR 1781). Both of these heritage assets are Grade II listed and form prominent features within the park setting.

#### PROPOSAL

- 4. This application is for Listed Building Consent for restoration works to the grade II listed War Memorial to include alterations / amendments to the existing War Memorial plinth and improvements to its setting.
- 5. The application is accompanied by the following surveys / reports:
  - Arboricultural Report
  - Conservation Management Plan
  - Consultation and Communication Plan
  - Design and Access Statement
  - Ecological Appraisal
  - Planning Statement
- 6. This application should also be considered with the accompanying Listed Building Consent application (reference P13/0150) and planning application (reference P13/0149) submitted in parallel to this application which relates to;
  - the change of use of the existing Print Room (associated with the main Council municipal offices to the north-western corner of the park) to a cafe with minor elevational changes;
  - the installation of an underground silt trap on the car park located towards the north east of Swinford Common;

- the dismantling, refurbishment and re-instatement of principal park gates and lanterns; and
- the alterations / amendments to the existing war memorial plinth and improvements to its setting.
- 7. The works form part of a major regeneration proposal for the park to allow for the restoration to a number of its original features and general improvement works. The proposal is being delivered following consultation with the local community. The scheme, in part, is being delivered by grant funding from the Heritage Lottery Fund as part of the 'Parks for People' programme.

# HISTORY

# 8. Application Site

APPLICATION	PROPOSAL	DECISION	DATE
LA/60/72	Full planning permission for an	Approved	06/09/60
	extension to the Council Offices		
LA/61/7	Full planning permission for a	Approved	22/02/61
	block of three garages		
LA/61/36	Full planning permission for an	Approved	19/05/61
	extension to the Council Offices		
LA/61/61	Full planning permission for a	Approved with	08/11/61
	sports pavilion and lavatories	Conditions	
LA/65/78	Full planning permission for an	Approved	06/08/65
	extension to the Council Offices		
LA/67/79	Full planning permission for the	Approved with	15/06/67
	construction of offices with mess	Conditions	
	room and store		
SB/71/88/S	Advertisement consent for a public	Approved with	10/12/71
	notice board	Conditions	
86/50458	Full planning permission for a	Approved with	03/04/86
	change of use from office	Conditions	
	accommodation to educational use		
	including extensions		
86/50577	Full planning permission for a	Approved with	24/04/86

	change of use from offices to glass	Conditions	
	museum and community facilities	Conditions	
86/51774	Full planning permission for an	Approved with	13/11/86
00/31774	extension to the car park	Conditions	13/11/00
00/50000	·		4.4/00/00
90/50963	Full planning permission for the	Approved with	14/06/90
	erection of a temporary mobile	Conditions	
	offices		
91/51307	Full planning permission for the	Approved with	12/09/91
	erection of a single storey office	Conditions	
	extension		
93/50071	Advertisement consent for the	Refused	18/03/93
	positioning of two metal sign cases		
	on entrance gates		
93/50070	Listed building consent for the	Refused	18/03/93
	positioning of two notice boards		
93/51060	Advertisement consent for the	Approved with	25/11/93
	display of a metal and Perspex	Conditions	
	advertisement case on the wall		
	near to the main entrance gates		
	(non-illuminated)		
95/51442	Full planning permission for a	Approved with	24/11/95
	temporary footpath crossover	Conditions	
95/51442	Full planning permission for the	Approved with	15/08/96
	erection of a timber bowling hut	Conditions	
96/50917	Full planning permission for the	Approved with	15/08/96
	erection of a timber bowling hut	Conditions	
97/50282	Full planning permission for the	Approved with	25/03/97
	construction of a new fire exit and	Conditions	
	other external / internal alterations		
97/51660	Full planning permission for the	Approved with	11/12/97
	demolition of existing machinery	Conditions	
	shed and erection of a		
	replacement machinery shed		
98/51796	Full planning permission for a car	Approved with	27/01/99
	park extension	Conditions	

99/50972	Full planning permission for an	Approved with	27/09/99
	extension to public toilets and	Conditions	
	sports changing facilities		
P03/1172	Listed Building Consent to affix	Approved with	26/09/03
	lettercut stone memorial plaque to	Conditions	
	'frank foley' in front of low curved		
	quadrant wall		
P04/0191	Full planning permission for the	Approved with	18/03/04
	location of mobile offices	Conditions	
P07/1259	Full planning permission for the	Approved with	15/08/07
	provision of new ornate steel	Conditions	
	double gates for Stanley Road		
	entrance / exit and an ornate steel		
	fence for Norton Road		
P08/1852	Full planning permission temporary	Approved with	11/02/09
	for the erection of an office building	Conditions	
	for five years		
P09/1380	Full planning permission for an	Approved with	15/12/09
	extension to the football changing	Conditions	
	rooms to create a new healthy hub		
P13/0149	Full planning permission for a	Pending	
	change of use of the existing Print		
	Room to a cafe with minor		
	elevational changes; The		
	installation of an underground silt		
	trap on the car park located		
	towards the north east of Swinford		
	Common; Dismantling,		
	refurbishment and re-instatement		
	of principal park gates and		
	lanterns; and Alterations /		
	amendments to the existing war		
	memorial plinth and improvements		
	to its setting.		
P13/0150	Listed building consent for the	Pending	

dismantling, refurbishment and re-	
instatement of principal park gates	
and lanterns	

# PUBLIC CONSULTATION

- 9. The application was advertised by the display of site notices at the following locations;
- The enclosed notice board at the park (near the principal entrance);
- The Healthy Hub within park;
- The secondary park entrance / exit off Stanley Road;
- The entrance to the car park adjacent to Swinford Common (off Stanley Road); and
- The notice board within Swinford Common.
- 10. The application was also advertised by the display of newspaper adverts. The final period for comment expired on 11 March 2013. No representations were received.

# OTHER CONSULTATION

- 11. English Heritage: Welcomes the proposals to refurbish Mary Stevens Park, an important 20<sup>th</sup> Century public park and designed landscape. The proposals to enhance the setting of the War memorial is particularly welcomed. English Heritage considers that the specification for these works is entirely appropriate and has no objection to them.
- 12. <u>Arboricultural Officer:</u> No objection raised as any associated works to the trees would be undertaken in accordance with the Council's adopted tree strategy to ensure that all the works that are undertaken are arboriculautrally sound and sufficiently justified.
- 13. The Amenities Society: No objection raised.
- 14. Ancient Monuments Society: No objection raised.
- 15. <u>Council for British Archaeology:</u> No objection raised.

- 16. <u>Garden History Society:</u> No objection raised.
- 17. Society for the Protection of Ancient Buildings: No objection raised.
- 18. The Georgian Group: No objection raised.
- The Victorian Society: Do not wish to comment on the proposals as the listed structures date from post 1915 and therefore are outside The Victorian Society's period of interest.
- 20. The Twentieth Century Society: No objection raised.
- 21. Friends of Mary Stevens Park: No objection raised.

# RELEVANT PLANNING POLICY

- 22. National Planning Guidance (2012)
  - National Planning Policy Framework
  - Planning for the Historic Environment Historic Environment Practice Guide
  - Circular 11/95 The Use Conditions in Planning Conditions
- 23. Black Country Core Strategy (2011)
  - CSP4 Place Making
  - EMP6 Cultural Facilities and the Visitor Economy
  - ENV 2 Historic Character and Local Distinctiveness
  - ENV 3 Design Quality
- 24. Saved Unitary Development Plan Policies (2005)
  - DD1 Urban Design
  - HE6 Listed Buildings

- HE8 Archaeology and Information
- HE11 Archaeology and Preservation

# 25. Supplementary Planning Documents / Guidance

Historic Environment

# ASSESSMENT

- 26. The main issues for consideration in this application are;
  - Principle
  - Impact upon the character and special architectural or historic interest of the statutorily listed structure
  - Trees

#### <u>Principle</u>

27. The proposed Mary Stevens Park restoration scheme is being delivered following consultation with the local community. The scheme in part is being delivered by grant funding from the Heritage Lottery Fund (HLF) as part of the 'Parks for People' programme. The submission for HLF assistance forms part of a wider 10 year vision for delivering improvements across the Park and ultimately meeting the requirements of achieving Green Flag award status on completion of the investment. A whole-park vision, aims and objectives have been agreed by the Council, user groups and stakeholders. This vision states;

'Mary Stevens Park will emerge as a treasured Borough Park, enjoyed by the community and all generations of Stourbridge and beyond, providing valuable wellbeing, recreational and sporting opportunities in a historic landscape setting."

Alterations / amendments to the existing war memorial plinth and improvements to its setting

- 28. The War memorial positioned off Queen's Drive within the northern aspect of the park, is a grade II listed structure which forms a prominent feature within the park setting. The war memorial was moved to its current position in the park in 1968 from its previous location in Stourbridge Town Centre, where it was unveiled in 1923.
- 29. The memorial comprises of a concrete stone stepped base with a Darley Dale stone plinth with Darley stone shaft. At the front and rear of the lower portion of the plinth are two descriptive panels in bronze, one depicting infantry tanks, (a despatch rider); and the other illustrating sailors manning a heavy gun on board a warship, both being suggestive of scenes of battle in which local members of the forces were engaged. Harmonising with these panels are two bronze inscription plates which are affixed to the sides of the plinth. Inscribed on one of the plates in low relief is the following:

'These men fought and died on many lands and seas - France, Belgium, Italy, Russia, Greece, Turkey, Mesopotamia, Palestine and the North Sea.'

The other plate bears the inscription:

'This Memorial was erected by public subscription to commemorate the heroism of the Rt. Hon. The Earl of Coventry, February 25th, 1923.'

- 30. Immediately above the bronze panels are bronze trophies surmounted by the main shaft, also of Darley Dale stone, on which are the bronze name plates. Over these are two bronze laurel wreaths, surrounding crests of the Worcestershire Regiment, and two bronze lions' heads, one each side of the shaft.
- 31. Installed to the top of the shaft is the bronze figure of Victorious Peace presenting a wreath to the names of the men below and holding a flag that has been furled in the cause of peace. It is peace rather than war that the memorial is emphasising.
- 32. The memorial was designed by Ernest Pickford, a member of the Stourbridge War Memorial Committee and the Bromsgrove Guild who had trained in architectural

design at the School of Art in Manchester. Manchester sculptor, John Cassidy modelled the figure of 'Victorious Peace' and two relief panels which decorate the memorial. The rich metalwork of the Stourbridge Memorial was cast at H. H Martyn & Co Ltd, Cheltenham, and by the Bromsgrove Guild.

- 33. The memorial stands at 7.6 metres in height and the Conservation Management Plan accompanying the planning application identifies that the general condition of the stonework appears to be good; however, the stonework has a considerable amount of sulphate staining to it which is exacerbated on the east side by the proximity of the mature Conifer tree belt. There is some loss of surface to the high level masonry on the south side but this appears to be generally sound at the present time. There is evidence that some previous re-pointing has been carried out, some of which is in hard cement mortars.
- 34. There are particular issues with regards to both the visual and physical accessibility of the feature. A dense line of coniferous trees screen the memorial from the eastern side of the park. In addition, consultation with the Stourbridge Royal British Legion who organised commemoration events at the memorial have found that there is insufficient space to manoeuvre around the memorial, particularly for those with mobility issues. Furthermore, the low level bow top fencing which currently encloses the war memorial and acts as a deterrent to inappropriate use, coupled with the lower concrete steps of the plinth reduces the overall aesthetic quality of the feature.
- 35. The proposed alterations / amendments to the war memorial plinth and improvements to its setting comprises of;
  - The removal of the coniferous tree planting to the rear of the memorial which visually encloses the feature and restricts full access;
  - Removal of the low level bow top fencing which encloses the memorial;
  - the incorporation of a low hedge and ornamental groundcover planting to the rear
    of War Memorial, and 4 No. Liquidamber styraciflua (Sweetgum) trees to the front
    and rear of the Memorial;

- Extension of the footprint around the Memorial with resin bonded gravel and high quality granite sett detailing, to enable greater use of the space;
- Installation of two high quality bespoke stone seats; and
- Concrete steps currently at the base of the war memorial to be faced with stone to match granite top step.
- 36. Saved Policy HE6 (Listed Buildings) of Dudley Unitary Development Plan commits the Council to resisting proposals that would have an adverse impact upon Statutorily Listed Structures or their settings whilst Policy ENV2 (Historic Character and Local Distinctiveness) of the Black Country Core Strategy states 'all development should aim to protect and promote the special qualities, historic character and local distinctiveness of the Black Country'. Also, Policy ENV2 states 'development proposals will be required to preserve and, where appropriate, enhance local character and those aspects of the historic environment together with their settings which are recognise as being of special historic, archaeological, architectural, landscape or townscape quality'. The Council will therefore resist the inappropriate alteration of, or addition to, listed structures.
- 37. This stance is reflected within Paragraph 132 of the National Planning Policy Framework which confirms that when considering the impact of a proposed development on the significance of a designated heritage asset, great weight should be given to the asset's conservation.
- 38. Paragraph 134 of the National Planning Policy Framework goes on to state that where a development proposal will lead to less than substantial harm to the significance of a designated heritage asset, this harm should be weighed against the public benefits of the proposal, including securing its optimum viable use.
- 39. The Planning for the Historic Environment Historic Environment Practice Guide (English Heritage) states that 'there are a number of potential heritage benefits that could weigh in favour of a proposed scheme:
  - It sustains or enhances the significance of a heritage asset and the contribution of its setting.

- It reduces or removes risks to a heritage asset.
- It secures the optimum viable use of a heritage asset in support of its long term conservation.
- It makes a positive contribution to economic vitality and sustainable communities.
- It is an appropriate design for its context and makes a positive contribution to the appearance, character, quality and local distinctiveness of the historic environment.
- It better reveals the significance of a heritage asset and therefore enhances our enjoyment of it and the sense of place.
- 40. Local Authorities have a statutory duty under the provisions of Sections 66 and 72 of the Planning (Listed Buildings and Conservation Areas) Act 1990 to, when exercising any of their planning powers to have special regard to certain matters including the desirability of preserving the setting of listed structures. It is therefore appropriate to consider how the development affects the listed structure.
- 41. The Historic Environment Team has been consulted on the scheme and also gave advice at the pre-application stage. The Historic Environment Team supports the proposal subject to the imposition of conditions. English Heritage also welcomes the proposals to enhance the setting of the War Memorial and considers that the specifications for these works is entirely appropriate and raise no objection. No other objections have been received by key stakeholders and therefore the works as proposed are deemed wholly appropriate and satisfactory and most welcome to safeguard and enhance this grade II listed heritage asset.

#### <u>Trees</u>

42. The proposed removal of the Conifer trees which form a backdrop to the War Memorial are essential to prevent any future sulphate staining to the stonework of the Grade II listed war memorial. Currently, the Conifer trees are exacerbating this issue on the eastern side of the memorial by the proximity of the mature Conifer tree belt. Part of the proposal for works to the War Memorial incorporates the

planting of a low hedge and ornamental groundcover planting to the rear of War Memorial, as well as 4 No. *Liquidamber styraciflua* (Sweetgum) trees to the front and rear of the Memorial. This revised planting layout would be wholly appropriate to safeguard the Grade II listed structure, whilst better exposing it to wider views. Furthermore, following consultation with the Arboricultural Officer, no objection to the removal of these trees is raised.

# CONCLUSION

43. The granting of Listed Building consent is justified in that the proposals would have no adverse impact upon the statutorily listed heritage asset but would by contrast contribute to sustaining its ongoing beneficial use. The scheme as proposed therefore accords with the relevant Policy criteria.

# RECOMMENDATION

44. It is recommended that the application be **approved subject to conditions**.

#### Reason for approval

The granting of Listed Building consent is justified in that the proposals would have no adverse impact upon the statutorily listed heritage asset but would by contrast contribute to sustaining its ongoing beneficial use. The scheme as proposed therefore accords with the relevant Policy criteria

The decision to grant planning permission has been taken with regard to the policies and proposals in the adopted Black Country Core Strategy (2011), the Saved Dudley Unitary Development Plan (2005) and to all other relevant material considerations.

The above is intended as a summary of the reasons for the grant of planning permission. For further detail on the decision please see the application report.

# **Informative**

This approval is granted in consideration of submitted proposals in respect of the Planning (Listed Buildings and Conservation Areas) Act 1990 only. This approval does not in any way confer compliance with Health and Safety Legislation in respect of materials and working practices. The applicant is advised to be acquainted with the Health and Safety at Work Etc, Act 1974, The Construction (Design and Management) Regulations 1994, and the Manual Handling Operations Regulation 1992, and to ensure that the handling, storage and use of materials together with all building operations is carried out in total compliance with the requirements of this legislation.

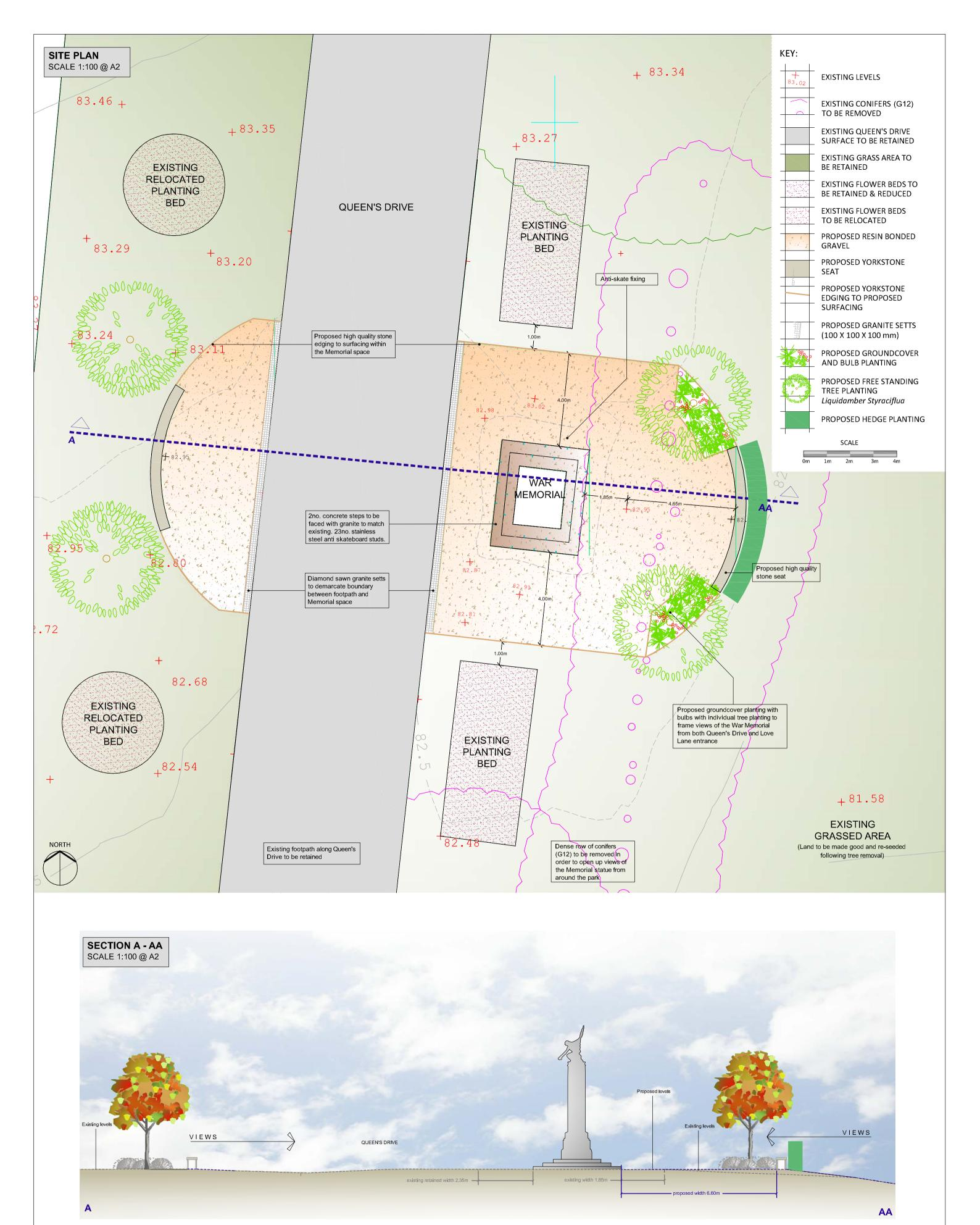
# Approval Statement

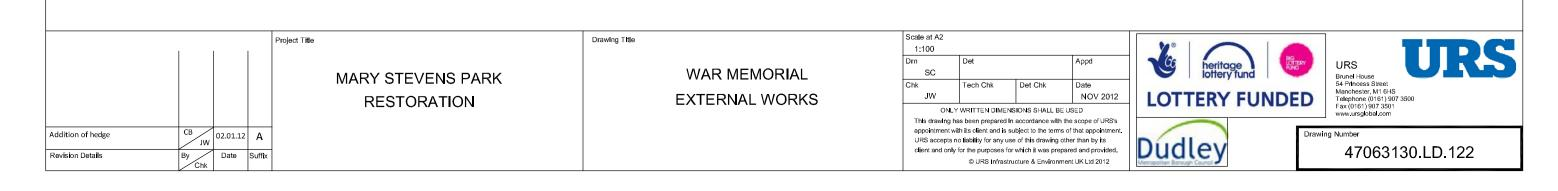
In dealing with this application the Local Planning Authority have worked with the applicant in a positive and proactive manner, seeking solutions to problems arising in relation to dealing with the application, by seeking to help the applicant resolve technical detail issues where required and maintaining the delivery of sustainable development. The development would improve the economic, social and environmental concerns of the area and thereby being in accordance with paragraphs 186 and 187 of the National Planning Policy Framework.

#### Conditions and/or reasons:

- 1. The development hereby permitted shall be begun before the expiration of three years from the date of this permission.
- The development hereby permitted shall be carried out in accordance with the following approved plans: 'Ordnance Survey 100019566 (Site Location Plan)' and '47063130.LD.125'.
- 3. No materials other than those indicated on the approved plans shall be used without the approval in writing of the local planning authority.
- 4. Any damage caused to the listed structure in performance of the works permitted by this approval shall be made good to the satisfaction of the local planning authority.
- 5. Detailed specifications of all operations, fabrications, components and materials to be used, including the submission of samples for approval by the local planning authority. Prior to the commencement of works to the war memorial sample pieces of work shall be carried out and offered for approval to demonstrate the visual compatibility of repairs to or replacement of stone work in respect of colour, texture, and tooling alongside original fabric and to agree the quality of interface that is acceptable between new and existing fabric.
- 6. Only alterations detailed and specified in this application will be permitted. All other existing fabric of the listed structure shall be afforded adequate protection against damage or unauthorised removal at all times throughout the works.











FAR LEFT:
PHOTOGRAPH SHOWING THE DETAILING AT THE TOP OF THE WAR MEMORIAL: THE STONEWORK, ORNATE PLAQUE AND SCULPTURE

This drawing has been prepared in accordance with the scope of URS's appointment with its client and is subject to the terms of that appointment. URS accepts no liability for any use of this drawing other than by its client and only for the purposes for which it was prepared and provided.

© URS Infrastructure & Environment UK Ltd 2012

LEFT:
PHOTOGRAPH SHOWING THE DETAILING AT THE BOTTOM OF
THE WAR MEMORIAL - THE STONEWORK, ORNATE
METALWORK DETAILING AND GRANITE AND CONCRETE STEPS

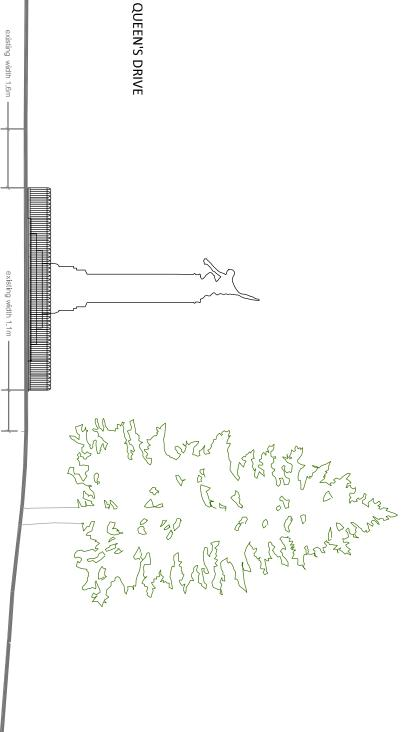
# NOTES

- The height dimensions provided are indicative. However, the plan dimensions have been obtained from the topographical drawing.

  For condition notes, refer to Mary Stevens Park Condition Survey (BFAW, June

2012)

For proposals, refer to drawing no. 47063130.LD.122.A entitled 'War Memorial: External Works'





HEATH FIELD

THE WAR MEMORIAL IN ITS EXISTING SETTING, WITH CONIFER TREE BELT TO REAR AND LOW BOW TOP FENCING AROUND ITS PERIMETER, PREVENTING ACCESS

Drawing Title WAR MEMORIAL **EXISTING** 

MARY STEVENS PARK

STOURBRIDGE

Revision Details

\_₽y

Date

Suffix

INDICATIVE CROSS SECTION THROUGH WAR MEMORIAL AND CONIFER BELT

Scale at A3: NTS

Drw CB Chk JW

App

Date FEB 13

Date Rev 47063130 LD 125







